





- introducing an economically designed ECDIS, bringing simplicity to life at sea

19" high visibility LCD screen
Simultaneous real-time radar & AIS overlay
Advanced route planning
Multiple and wide screen viewing
High-speed graphic processor



JAN-701B performance features

Unique features

• The JAN-701B is a newly developed multi-functional ECDIS. It is ergonomically designed to enhance the working environment and man/machine interfaces, providing continuous position and navigational safety information.



Radar overlay

The JRC JAN-701B offers practical radar usage with ECDIS, more than just overlaying a rough radar image. The radar image has a high resolution when interfaced with JRC radars. The radar image does not hide the priority objects of vector charts, but overlays them on the radar image. At the same time, brilliance and clutter controls of the radar images continues to be operable.

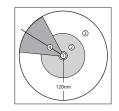
AIS targets

The AIS is an important key device used to indicate AIS target symbol and information on the ECDIS. These targets are very useful, as it provides the maneuvering conditions of other ships at a glance, allowing for safe and effective navigation. The name of



Also, it is easy to activate, deactivate and switch between AIS target symbols. This simply can be done with an integrated AIS filter, prioritising the targets within a dedicated area.

the vessels, and bearing, range, speed, length, heading and much more AIS target specifics from other ships are received and displayed. The AIS symbols are continuously displayed on-screen without the influence of the radar characteristics. The AIS targets are never shielded by ground, rain or cloud reflections, nor are they eliminated by adjustments of anti-sea or anti-rain clutter.



- 1. vessels' position
- 2. ring area
- 3. sector area
- 4. heading area



Multi-view

Multiple and wide screen viewing is possible with the new JAN-701B. You can divide the chart screen into two sections, in which the same or different charts can be displayed, in a mixture of ways. In this field of view, it provides a 'look-ahead' capability, especially useful in coastal areas. With the wide screen view function, an additional screen in the display area, showing a segment of the chart, allows viewing at a glance.

- developed for maximum ease of use

Flexible black box configuration

The ECDIS system is available in stand alone and desktop versions to suit your type of vessel. In the desktop version, the processor unit is the heart of the JAN-701B, allowing for flexible installation approach in confined spaces.

User interface

With its simplified menu structure, the new JAN-701B shares the same insightful user interface as found in JRC's new radar series. The consistent visual appeal and intuitive usage is of great importance on the vessels bridge, especially being a working and living environment for thousands of vessels' officers on a day to day base.







You can easily connect a wide range of navigation equipment to acquire more information. The ECDIS will display exactly the info you need in a clear, uncluttered format, reducing the risk of accidents. This results in a more relaxing and secure operation. Even equipment from different manufacturers can be incorporated.



More powerful than ever

The JAN-701B incorporates two Tornado™ processors, which are exclusively developed and designed by JRC, bringing a new level of performance and reliability to ECDIS operation. The new Tornado™ processors, which equal the power of eight conventional processors, allow radar overlay processing within a few milliseconds before displayed. This generates a smooth and fast image update. The advanced system architecture, make the JAN-701B series probably the most sophisticated ECDIS available today.

CCRP

As set by IMO regulations, a Consistent Common Reference Point (CCRP) is a location on own ship, to which all horizontal measurements, such as target range, bearing, relative course/ speed, closest point of approach, or time to closest point of approach are referenced.



Where multiple antennas are installed, different position offsets for each antenna in the radar system should be applied with respect to the CCRP. If you switch between scanners (up to 8 possible - option), the information displayed is generated, which allow for consistency and uniform output.



Man OverBoard

Some items could strike you on the vessel, a slippery deck or unexpected movement of the vessel are situations in which a person may possibly fall of the vessel. The JAN-701B integrates a single-press Man OverBoard (MOB) operation. Instantly, a dedicated symbol arises on the screen, providing a range detailed info such as positioning, bearing, range and time till arriving at MOB. This emergency system enables immediate and accurate search and rescue efforts.



- easy user interface

New keyboard design

The new keyboard design of the JAN-701B allows you to carry out all operations simply by using the keyboard or on-screen by use of the trackball.



The responsive feel keys allow logical and precise operation and also integrate function keys for one-touch access to VIDEO, RAIN, SEA and GAIN. This makes is seamlessly to navigate through all commonly used tasks.

Optimised viewing

The JAN-701B 19-inch colour display is able to show bright, high-resolution imagery. With a press of a button, the screens' brightness can automatically be adjusted to the most optimal condition.

You can also select from multiple background modes e.g. day/dusk/ night, a practical feature which facilitates a clear sight, this in view of the ever changing lightening conditions on the bridge.



JRC StarNetwork™

JRC has been providing sales and support of products since 1915. Today, JRC offers comprehensive assistance through its organisation, in partnership with a worldwide StarNetwork™ of over 270 fully trained and qualified partners and agents, assisting you 24 hours a day, 7 days a week and 365 days a year.



JAN-701B - routing flexibility



Route planning with table editor while displaying waypoints

Advanced route planning

The advanced nature of JRC's new ECDIS system allows route planning in different ways. Either plan your route by using the table editor, while displaying current waypoint or graphically draw your next waypoint on the chart. Editing the route is just as simple as inserting. Dedicated menus are readily available to assist the mariner in effective route planning. Not only can you save the routes, but import favourite or commonly used files, even from previously ECDIS models, using industry-standard CSV format.

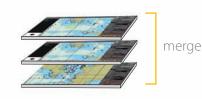
During the voyage, you can add an alternative route, which can be displayed simultaneously. You can move, insert, add and delete waypoints instantly and easily exchange the alternative route with route in progress, at your own convenience.

Editing the user maps

The JAN-701B provides a rich suite of objects which you single-handedly can enter, move, insert and add on user maps. The objects consist of symbols, lines, areas and texts. From buoys







to buildings and harbour to seabed signals, JRC's new ECDIS has a total of over 40 categories and 30 sub-categories, which include more than 250 graphics readily available for endless possibilities.

The user map is linked to the chart, and even if there are multiple user maps, you can easily select or merge.

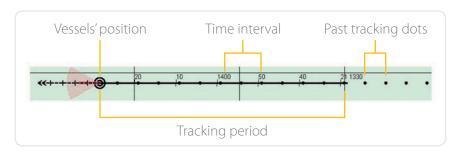
A few examples



Track and time label

The vessels' primary position is saved with a minimum interval of three seconds, and the tracking period on the chart is displayed up to 24 hours. Conveniently mark your past track, choosing out of seven colours, eight tracking periods, ten time intervals and eight nautical mile presets.





version comparison

What's standard in the box?

With our new JAN-701B ECDIS series you have four system choices to select from. All are available in desktop or stand alone version, making it more than ideal for your preferred installation approach.

JAN-701B stand alone-desktop

Versions	SOO•FOO	SOR•FOR	SCR•FCR	SCO•FCO
Stand alone unit	0	0	0	0
Display				
Keyboard	0	O	O	0
ECDIS software	0	0	Ο	0
Radar overlay		0	0	
Analogue interface			Ο	0
Conning software			0	0
Accessories	0	0	Ο	0
Installation kit	0	0	0	0
Operation manual	Ο	0	0	Ο

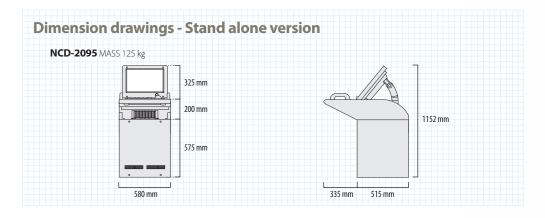
SOO ECDISSOR ECDIS/radarSCR ECDIS/radar/conningSCO ECDIS/conningFOO ECDISFOR ECDIS/radarFCR ECDIS/radar/conningFCO ECDIS/conning

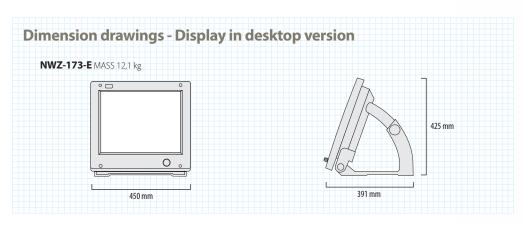
Version comparison

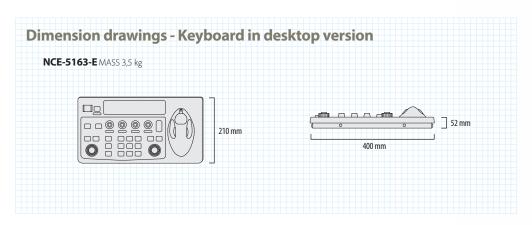
Below a specification comparison between the different versions available.

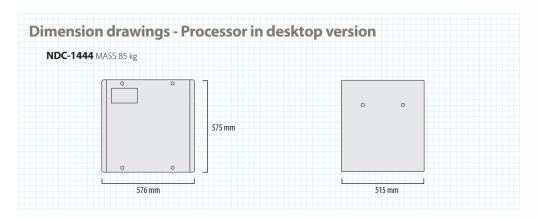
Versions	SOO•FOO	SOR•FOR	SCR•FCR	SCO•FCC
Console design				
Tilting display	0	0	0	0
Hardware design				
Vibration absorber	0	0	0	0
CD/DVD ROM drive	0	0	0	0
Dual hard disk	0	0	0	0
Silicon disk	0	0	0	0
Battery for auto shut down	0	0	0	0
Network adapter (LAN)	0	0	0	0
Radar interface				
Radar video input		0	0	
Serial interface				
Gyro	0	0	0	0
Doppler log (VBW)	0	0	0	0
GPS (GGA, VTG, ZDA, DTM, GNS)	0	0	0	0
NAVTEX (JRC format)	0	0	0	0
Echo sounder (DPT)	0	0	0	0
ARPA (TTM)	0	0	0	0
ANFA (TIM) AIS (VDM)				
Auto pilot (HTC, HTD)	0	0	0	0
	0	0	0	0
Anemometer (MWV)			0	0
Atmospheric pressure (MTA, XDR)			0	0
Air temperature (MMB, XDR)			0	0
Water temperature (MTW, XDR)			0	0
Humidity (MHU, XDR)			0	0
Rudder angle (RSA)			0	0
Rate of turn (ROT)			0	0
Engine RPM (RPM, PJM07)			0	0
Other serial input (option)			0	0
Analogue interface				
Gyro (synchro or step)	O ¹	O ¹	O ¹	01
_og (200P/NM)	O ¹	O ¹	O ¹	01
Anemometer (synchro or 4-20mmA)			0	0
Rudder angle (synchro or 4-20mmA)			0 _	0
Bow thruster pitch (4-20mmA)			0 /	0
Bow thruster RPM (4-20mmA)			0	0
Stern thruster pitch (4-20mmA)			0	0
Stern thruster RPM (4-20mmA)			0	0
Propeller pitch (4-20mmA)			0	0
Propeller RPM (4-20mmA)			0	0
Dry contact				
Original (6 points)	0	0	0	0
Option (6 points)	O ²	O ²	0	0
Speror (a points)				

- dimensions and mass









JAN-701B – specifications

Model		JAN-701B			
IMO compliant		V			
General					
	OS	Windows XP embedded			
	Power supply	AC 100-115, 200-230 V ±10%, 60/50Hz ±5%			
	Power consumption	280VA or less			
Display					
	Size	19" colour LCD display			
	Resolution	1280x1024 dot (SXGA)			
	EBL	2 (EBL1/EBL2)			
	VRM	2 (VRM1/VRM2)			
	Bearing indication	north-up / course-up (simultaneously in multi view)			
	Presentation mode	true / relative / free motion			
	Multi display areas	2 (longitudinal, transverse, picture in picture)			
	Scale	1:1.000 up to 1:75.000.000			
	Range	0.125 - 96nm			
Route plann					
	Input	graphical or numerical			
	Safety check	grounding, obstruction, dangerous areas			
	Import/export format	CSV			
	Limit check	1) TCS only: turn radius, route width			
Monitoring					
	Plotting	Own vessel position and track			
	ARPA tracking	200 (100 from No.1 Radar + 100 from No.2 Radar)			
	AIS tracking	300 (sleeping + activated)			
	AIS class	class A + class B			
	AIS/ARPA alarm	CPA/TCPA			
Chart mana		CHITCH			
Criar Critaria	Updating	semi-auto / manual (available via ChartCo)			
	Data correction	available			
Conning dis		uvulubic			
coming dis	Navigation screen	date/time, speed, route planning info, engine data, rudder data, weather/sea conditions			
	Harbour/docking screen				
	Alarm management screen	complete and detailed alarm status, acknowledge			
Interfaces	/ dam management sereen	complete and detailed diarm status, devilonicage			
interfaces	Gyro input	2) IEC61162-2 or synchro/step			
	Log input	2) IEC61162-1 or 200 pulse			
	Remote maintenance	possible			
	Copying route	FD / USB			
	Network	LAN (10/100Mbps)			
Optional ite		Entra (10) (100mbps)			
	ultiple radars/RPS connector)	7EZNA4008			
Junction box route HUB		CQD-10			
Gyro interface unit		MPXP34120			
Mini keyboard		5EZKT00022			
	ning system (RPS)	JAN-1186-19			
		MPXP33088			
Display cover Display hood		MPOL30350			
Pishigh 1100	u	INIL OF 20220			

¹⁾ JAN-701B is compliant with TCS, specified in IEC62065 - Category B/C 2) Gyro I/F unit is needed

• Specifications may be subject to change without notice.

For further information, contact:



Main Office: Fujisawa bldg. 30-16, Ogikubo 4-chome

Suginami-ku, Tokyo 167-8540, Japan Telephone: +81-3-6832-1816

Facsimile: +81-3-6832-1845

Overseas Branches : Seattle, Amsterdam, Athens, Manila Liaison Offices : Taipei, Jakarta, Singapore, Hanoi, Hamburg, New York

ISO9001, ISO14001 Certified

28EM